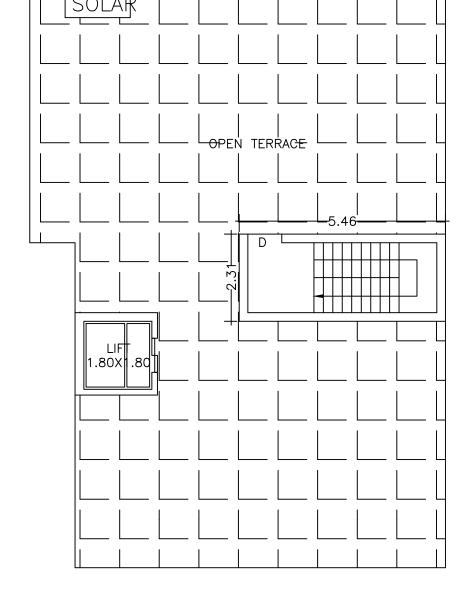


BED ROOM HOME THEATER 5.35X4.25 STORE W 2.75X1.85 A.TOILET 3.10X2.00 → 0.23thk. WALL ∥1.80x∦.8d¶ -----COLUNM M.BED ROOM DRESS 2.10X3.60 7.25X6.29 EXISTING FOUNDATION ELEVATION SECTION @ A-A



PROPOSED TERRACE FLOOR PLAN

Block :SUMAN (KUMAR)

Floor Name	Total Built Up Area	Existing Built Up Area	Built Up Built Up		Deductions (Area in Sq.mt.)				Existing FAR Area		Total FAR Area	Tnmt (No.)
Name	(Sq.mt.)	(Sq.mt.)	(Sq.mt.)	StairCase	Lift	Lift Machine	Void	Parking	(Sq.mt.)	Resi.	Resi. (Sq.mt.)	
Terrace Floor	9.25	0.00	9.25	6.01	0.00	3.24	0.00	0.00	0.00	0.00	0.00	00
Prop.second Floor	182.84	0.00	182.84	0.00	3.24	0.00	13.57	0.00	0.00	166.03	166.03	00
Ext.& Additions to First Floor	182.84	111.24	71.60	0.00	3.24	0.00	0.00	0.00	108.00	71.60	179.60	00
Ext.ground Floor	186.30	186.30	0.00	0.00	3.24	0.00	0.00	0.00	183.06	0.00	183.06	01
Ext.stilt Floor	95.36	0.00	95.36	0.00	0.00	0.00	0.00	90.16	0.00	0.00	5.20	00
Total:	656.59	297.54	359.05		9.72	3.24	13.57	90.16	291.06	237.63	533.89	01
Total Number of Same Blocks	1											
Total:	656.59	297.54	359.05	6.01	9.72	3.24	13.57	90.16	291.06	237.63	533.89	01

SCHEDULE OF JOINERY:

BLOCK NAME	NAME	LENGTH	HEIGHT	NOS
SUMAN (KUMAR)	D1	0.76	2.10	11
SUMAN (KUMAR)	D	0.90	2.10	14

SCHEDULE OF JOINERY:

BLOCK NAME	NAME	LENGTH	HEIGHT	NOS
SUMAN (KUMAR)	V	1.00	0.70	12
SUMAN (KUMAR)	W	1.80	1.67	35

PROPOSED SECOND FLOOR PLAN

UnitBUA Table for Block :SUMAN (KUMAR)

FLOOR	Name	UnitBUA Type	Entity Type	UnitBUA Area	Carpet Area	No. of Rooms	No. of Tenement
EXT.GROUND FLOOR PLAN	SPLIT 01	FLAT	Existing	528.69	441.93	9	1
EXT.& ADDITIONS TO	SPLIT 01	FLAT	Existing	0.00	0.00	4	0
FIRST FLOOR PLAN	SPLIT 01	FLAT	Proposed	0.00	0.00	3	U
PROP.SECOND FLOOR PLAN	SPLIT 01	FLAT	Proposed	0.00	0.00	7	0
Total:	-	-	-	528.69	441.93	23	1

Block USE/SUBUSE Details

Block Name	Block Use	Block SubUse	Block Structure	Block Land Use Category
SUMAN (KUMAR)	Residential	Plotted Resi development	Bldg upto 11.5 mt. Ht.	R

FAR &Tenement Details

Block	No. of Same Bldg	Total Built Up Area	Existing Built Up Area	Proposed Built Up Area	[Deductio	ons (Area in	Sq.mt.)		Existing FAR Area (Sq.mt.)	Proposed FAR Area (Sq.mt.)	Total FAR Area (Sq.mt.)	Tnmt (No.)
		(Sq.mt.)	(Sq.mt.)	(Sq.mt.)	StairCase	Lift	Lift Machine	Void	Parking	(04.1111.)	Resi.	(Oq.mi.)	
SUMAN (KUMAR)	1	656.59	297.54	359.05	6.01	9.72	3.24	13.57	90.16	291.06	237.63	533.89	01
Grand Total:	1	656.59	297.54	359.05	6.01	9.72	3.24	13.57	90.16	291.06	237.63	533.89	1.00

Approval Condition:

This Plan Sanction is issued subject to the following conditions

1. Sanction is accorded for the Residential Building at 1, No.1,1st Cross Madhavanagar, Bangalore. 2. Sanction is accorded for Residential use only. The use of the building shall not be deviated to any

other use. 3.90.16 area reserved for car parking shall not be converted for any other purpose. 4.Development charges towards increasing the capacity of water supply, sanitary and power main

has to be paid to BWSSB and BESCOM if any. 5. Necessary ducts for running telephone cables, cubicles at ground level for postal services & space for dumping garbage within the premises shall be provided.

6. The applicant shall INSURE all workmen involved in the construction work against any accident / untoward incidents arising during the time of construction. 7. The applicant shall not stock any building materials / debris on footpath or on roads or on drains.

The debris shall be removed and transported to near by dumping yard. 8. The applicant shall maintain during construction such barricading as considered necessary to prevent dust, debris & other materials endangering the safety of people / structures etc. in & around the site.

9. The applicant shall plant at least two trees in the premises. 10.Permission shall be obtained from forest department for cutting trees before the commencement

11.License and approved plans shall be posted in a conspicuous place of the licensed premises. The building license and the copies of sanctioned plans with specifications shall be mounted on a frame and displayed and they shall be made available during inspections.

12.If any owner / builder contravenes the provisions of Building Bye-laws and rules in force, the Architect / Engineer / Supervisor will be informed by the Authority in the first instance, warned in

the second instance and cancel the registration if the same is repeated for the third time. 13.Technical personnel, applicant or owner as the case may be shall strictly adhere to the duties and responsibilities specified in Schedule - IV (Bye-law No. 3.6) under sub section IV-8 (e) to (k). 14. The building shall be constructed under the supervision of a registered structural engineer. 15.On completion of foundation or footings before erection of walls on the foundation and in the case of columnar structure before erecting the columns "COMMENCEMENT CERTIFICATE" shall be obtain 16.Drinking water supplied by BWSSB should not be used for the construction activity of the building. 17. The applicant shall ensure that the Rain Water Harvesting Structures are provided & maintained in good repair for storage of water for non potable purposes or recharge of ground water at all times having a minimum total capacity mentioned in the Bye-law 32(a).

18.If any owner / builder contravenes the provisions of Building Bye-laws and rules in force, the

authority will inform the same to the concerned registered Architect / Engineers / Supervisor in the first instance, warn in the second instance and cancel the registration of the professional if the same is repeated for the third time. 19. The Builder / Contractor / Professional responsible for supervision of work shall not shall not materially and structurally deviate the construction from the sanctioned plan, without previous

approval of the authority. They shall explain to the owner s about the risk involved in contravention of the provisions of the Act, Rules, Bye-laws, Zoning Regulations, Standing Orders and Policy Orders of 20.In case of any false information, misrepresentation of facts, or pending court cases, the plan

sanction is deemed cancelled. Special Condition as per Labour Department of Government of Karnataka vide ADDENDUM

(HosadaagiHoodike) Letter No. LD/95/LET/2013, dated: 01-04-2013 : 1.Registration of

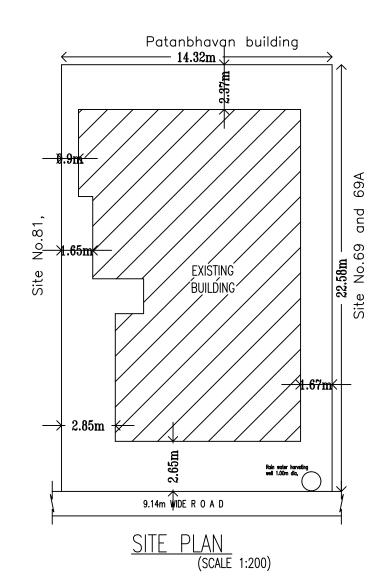
Applicant / Builder / Owner / Contractor and the construction workers working in the

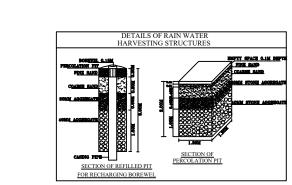
construction site with the "Karnataka Building and Other Construction workers Welfare Board"should be strictly adhered to 2.The Applicant / Builder / Owner / Contractor should submit the Registration of establishment and list of construction workers engaged at the time of issue of Commencement Certificate. A copy of the same shall also be submitted to the concerned local Engineer in order to inspect the establishment and ensure the registration of establishment and workers working at construction site or work place.

3. The Applicant / Builder / Owner / Contractor shall also inform the changes if any of the list of workers engaged by him. 4.At any point of time No Applicant / Builder / Owner / Contractor shall engage a construction worker in his site or work place who is not registered with the "Karnataka Building and Other Construction workers Welfare Board".

1.Accommodation shall be provided for setting up of schools for imparting education to the children o construction workers in the labour camps / construction sites 2.List of children of workers shall be furnished by the builder / contractor to the Labour Department

3.Employment of child labour in the construction activities strictly prohibited. 4.Obtaining NOC from the Labour Department before commencing the construction work is a must. 5.BBMP will not be responsible for any dispute that may arise in respect of property in question. 6.In case if the documents submitted in respect of property in question is found to be false or fabricated, the plan sanctioned stands cancelled automatically and legal action will be initiated.





Note: Earlier plan sanction vide L.P No._

is deemed cancelled.

The modified plans are approved in accordance with the acceptance for approval by the Assistant director of town planning (EAST) on date: Vide Ip number :

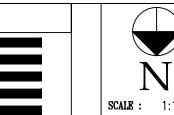
BBMP/Ad.Com./EST/1563/19-2(subject to terms and conditions laid down along with this modified building plan approval.

Validity of this approval is two years from the date of issue.

ASSISTANT DIRECTOR OF TOWN PLANNING (EAST

BHRUHAT BENGALURU MAHANAGARA PALIKE

COLOR INDEX PLOT BOUNDARY ABUTTING ROAD PROPOSED WORK (COVERAGE AREA) EXISTING (To be retained) EXISTING (To be demolished)



297.54

656.59

AREA STATEMENT (BBMP)	VERSION NO.: 1.0.11					
/INC/YOT/TEMENT (BBM)	VERSION DATE: 01/11/2018					
PROJECT DETAIL:						
Authority: BBMP	Plot Use: Residential	Plot Use: Residential				
Inward_No: BBMP/Ad.Com./EST/1563/19-2	Plot SubUse: Plotted Resi developn	nent				
Application Type: Suvarna Parv	angi Land Use Zone: Residential (Main)					
Proposal Type: Building Permis	sion Plot/Sub Plot No.: 1					
Nature of Sanction: Addition or Extension	City Survey No.: 1					
Location: Ring-I	Khata No. (As per Khata Extract): 1					
Building Line Specified as per Z	.R: NA PID No. (As per Khata Extract): 77-	95-1				
Zone: East	Locality / Street of the property: No.	1,1st Cross Madhavanagar				
Ward: Ward-093						
Planning District: 103-Gandhi N	agar					
AREA DETAILS:	•	SQ.MT.				
AREA OF PLOT (Minimum)	(A)	323.3				
NET AREA OF PLOT	(A-Deductions)	323.3				
COVERAGE CHECK	·	•				
Permissible Cove	erage area (75.00 %)	242.5				
Proposed Covera	ge Area (29.49 %)	95.3				
Achieved Net co	verage area (29.49 %)	95.3				
Balance coverag	e area left (45.51 %)	147.1				
FAR CHECK		•				
Permissible F.A.I	R. as per zoning regulation 2015 (1.75)	565.8				
	within Ring I and II (for amalgamated plot -)	0.0				
	rea (60% of Perm.FAR)	0.0				
Premium FAR fo	Plot within Impact Zone (-)	0.0				
Total Perm. FAR		565.8				
Residential FAR	(44.51%)	237.6				
Existing Residen	291.0					
Proposed FAR A	Proposed FAR Area					
Achieved Net FA	R Area (1.65)	533.8				
Balance FAR Are	a (0.10)	31.9				
BUILT UP AREA CHECK						
Proposed BuiltUp	Area	656.5				

Approval Date: 02/15/2020 3:18:36 PM

Achieved BuiltUp Area

Existing BUA Area

Payment Details

	Sr No.	Challan	Receipt	Amount (INR)	Payment Mode	Transaction	Payment Date	Remark
		Number	Number	Amount (iivit)	ayment wode	Number	r dyffierit Date	lent Date Remark
	1	BBMP/41472/CH/19-20	BBMP/41472/CH/19-20	807	Online	9852208815	02/14/2020	
	ı	DDIVIP/41472/CH/19-20	BBIMP/41472/CH/19-20 607		Online	9002200010	12:16:10 PM	-
		No.	Head			Amount (INR)	Remark	
		1	Scrutiny Fee			807	-	

Required Parking(Table 7a)

Block	Type	SubUse Area		Units		Car		
Name	туре	Subose	(Sq.mt.)	Reqd.	Prop.	Reqd./Unit	Reqd.	Prop.
SUMAN (KUMAR)	Residential	Plotted Resi development	525.001 - 675	1	1	4	4	-
	Total :		-	-	1	-	4	3

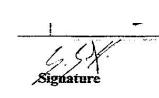
Parking Check (Table 7b)

Vehicle Type	Re	eqd.	Achieved		
verlicie rype	No.	Area (Sq.mt.)	No.	Area (Sq.mt.)	
Car	4	55.00	3	41.25	
Total Car	4	55.00	3	41.25	
TwoWheeler	-	13.75	0	0.00	
Other Parking	-	-	-	48.91	
Total		68.75		90.16	

OWNER / GPA HOLDER'S SIGNATÚRE

OWNER'S ADDRESS WITH ID NUMBER & CONTACT NUMBER :

S.Suman Kumar No.1,1st Cross Madhavanagar No.1,1st Cross Madhavanagar



ARCHITECT/ENGINEER /SUPERVISOR 'S SIGNATURE Harinag.S.P #66, Dharmaraja Koil Street,

Shivajinagar. #66, Dharmaraja Koil Street , Shivajinagar. BCC/BL-3.6/E:3384:09-10



PROJECT TITLE :

PLAN FOR EXISTING STILT & GROUND FLOOR AND ADDITIONS TO FIRST FLOOR AND PROPOSED SECOND FLOOR RESIDENTIAL BUILDING AT NO.1 (OLD 80) IST CROSS MADHAVANAGAR BANGALORE

DRAWING TITLE :	204094296-14-02-2020
	11-32-44\$_\$47X75
	EV

SHEET NO: 1